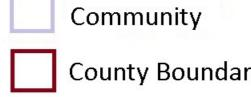


## Santa Cruz County PSPS\_11-20-19\_TP9\_C-01\_BaseLine\_PUBLIC



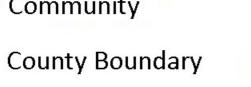
0


2.5



5

Miles









Last Updated Pacific Gas and November 18, 2019 **Electric Company** 02:11 PM

The information in this map is intended only to provide customers with a general estimate regarding potential locations that may be impacted by a PSPS event should one become necessary. Conditions affecting a possible PSPS event can change quickly and the actual impact of a future **PSPS** event is uncertain.